

1922

Rangeley, 1922

Sanborn Map Company

Follow this and additional works at: https://digitalcommons.library.umaine.edu/me_sanbornmaps




Part of the [Geography Commons](#), and the [History Commons](#)

Recommended Citation

Sanborn Map Company, "Rangeley, 1922" (1922). *Sanborn Maps of Maine*. 4.
https://digitalcommons.library.umaine.edu/me_sanbornmaps/4

This Book is brought to you for free and open access by DigitalCommons@UMaine. It has been accepted for inclusion in Sanborn Maps of Maine by an authorized administrator of DigitalCommons@UMaine. For more information, please contact um.library.technical.services@maine.edu.



WATER FACILITIES

Water works owned by Rangeley Water Co. constructed 1905. Gravity system, supply from Saddle Back stream, 4 miles S.E. of Post Office. Water flows through 5" main to system and reservoir. Located 2 mile N. of P.O. capacity 35,000 gals. elevated 235' above Main St. at R.O. 8 miles of cast iron water pipe 8" to 37" hydrants, daily consumption about 15,000 gals.

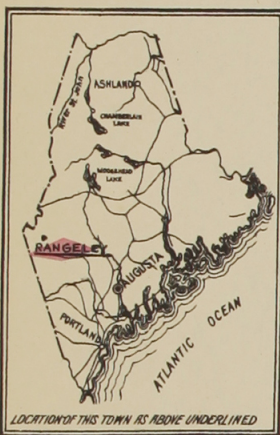
FIRE DEPARTMENT

30 call men. Hand engine. 1 H.W. truck. hose cart. 2 hose reels. 2500' 2 1/2" hose. Public lights: electric. Streets not paved. No fire limits.

SCALE 100 FT TO AN INCH

KEMPTON LUMBER CO SAW MILL


NO WATCHMAN. MAN SLEEPS ON PREMISES. NO. 1 POWER. STEAM FUEL WASTE. LIGHTS. ELECTRIC 600 GAL. DERIVE F.P. WHICH DRAWS FROM LAKE. 2 HYD. 5' 300' 2 1/2" HOSE.



KEY

WINDING LINES WITH ARROWS
FIRE WALL GIN. ABV. ROOF
METAL CORNER
CORNER OF W. & S. ROOF
SLOPE OF W. & S. ROOF
FRAME PARTITION
OPENING WITH IRON DOOR
"STANDARD"
IRON DOOR
WINDOWS & IRON SHUTTERS
WINDOW 1ST STORY
WINDOWS 1ST & 2ND STORIES
"2" 2 1/2" 4"
STABLE (CB) - CONCRETE BLOCK
BUILDINGS COLORED YELLOW ARE FRAME
BRICK
RED
BLUE
GRAY
BROWN FIRE PROOF
INDICATE AUTOMATIC
RELATIVE HEIGHTS
SPRINKLERS
FIRE STATION AS SHOWN ON KEY MAP
ALTERNATE STREET NUMBERS ARE ACTUAL
CONSECUTIVE STREET NOS ARE ARBITRARY

Rangeley Lake



OQUOSSOC ANGLING ASSOCIATION.
INDIAN ROCK
Located 8 1/2 Miles N.W. of Rangeley.

CHARTERER LIVES ON PREMISES. 1 BULL-DOZER. 75 GAL. PUMP & 1 CENTRIFUGAL PUMP CAPCY 100 GALS PER MINUTE. DRIVEN BY GASOLINE POWER (AUXILIARY) 200' 1" HOSE. 14,000 GAL. WT. ELEV. 30'.

Scale 100 Ft to One Inch.
Copyright 1922 by the Sanborn Map Co.

Kennebago River

Haley's Pond

DEAD RIVER

PARK

36

13

14

15

36

13

14

15

36

13

14

15

36

13

14

15

36

13

14

15

36

13

14

15

36

13

14

15

36

13

14

15

36

13

14

15

36

13

14

15

36

13

14

15

36

13

14

15

36

13

14

15

36

13

14

15

36

13

14

15

36

13

14

15

36

13

14

15

36

13

14

15

36

13

14

15

36

13

14

15

36

13

14

15

36

13

14

15

36

13

14

15

36

13

14

15

36

13

14

15

36

13

14

15

36

13

14

15

36

13

14

15

36

13

14

15

36

13

14

15

36

13

14

15

36

13

14

15

36

13

14

15

36

13

14

15

36

13

14

15

36

13

14

15

36

13

14

15

36

13

14

15

36

13

14

15

36

13

14

15

36

13

14

15

36

13

14

15

36

13

14

15

36

13

14

15

36

13

14

15

36

13

14

15

36

13

14

15

36

13

14

15

36

13

14

15

36

13

14

15

36

13

14

15

36

13

14

15

36

13

14

15

36

13

14

15

36

13

14

15

36

13

14

15

36

13

14

15

36

13

14

15

36

13

14

15

36

13

14

15

36

13

14

15

36

13

14

15

36

13

14

15

36

13

14

15

36

13

14

15

36

13

14

15

36

13

14

15

36

13

14

15

36

13